

UNIVERSITY OF CAMBRIDGE INTERNATIONAL EXAMINATIONS International General Certificate of Secondary Education

CANDIDATE NAME					
CENTRE NUMBER			CANDIDATE NUMBER		

MATHEMATICS

0580/11, 0581/11

Paper 1 (Core)

October/November 2008

1 hour

Candidates answer on the Question Paper.

Additional Materials: Electronic Calculator Mathematical tables (optional) Tracing paper (optional)

Geometrical Instruments

SUITABLE FOR HEARING IMPAIRED CANDIDATES

READ THESE INSTRUCTIONS FIRST

Write your Centre number, candidate number and name on all the work you hand in.

Write in dark blue or black pen.

You may use a soft pencil for any diagrams or graphs.

Do not use staples, paper clips, highlighters, glue or correction fluid.

DO NOT WRITE IN ANY BARCODES.

Answer all questions.

If working is needed for any question it must be shown below that question.

Electronic calculators should be used.

If the degree of accuracy is not specified in the question, and if the answer is not exact, give the answer to three significant figures. Give answers in degrees to one decimal place.

For π , use either your calculator value or 3.142.

At the end of the examination, fasten all your work securely together.

The number of marks is given in brackets [] at the end of each question or part question.

The total of the marks for this paper is 56.

For Examiner's Use						


This document consists of 9 printed pages and 3 blank pages.



1 Write down a multiple of 4 and 14 which is less than 30.

For Examiner's Use

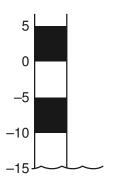
2



Write down the order of rotational symmetry of the diagram above.

Answer [1]

3 On 1st August the level of water in a lake was -15 metres. A month later the level was 2 metres higher. Write down the new level of water.



Answer _____ m [1]

4 The area of a square is 42.25 cm². Work out the length of one side of the square.

Answer ____ cm [1]

5 Expand the brackets and simplify 5x - 6(3x - 2).

Answer _____ [2]

6	The scale on a map is 1:250 000.
	A road is 4.6 centimetres long on the map.
	Calculate the actual length of the road in kilometres.

For Examiner's Use

Answer	km	[2]

<

7

Choose one of the symbols above to complete each of the following statements.

(a) 74% $\frac{5}{7}$

[1]

(b) $\left(\frac{1}{2}\right)^{-3}$

[1]

8 Juanita changed \$20 into euros . The exchange rate was €1=\$1.2685. How many euros did she receive? Give your answer correct to 2 decimal places.

9 Solve the equation 5x + 2 = 53.

$$Answer x =$$
 [2]

10 The River Nile is 6700 kilometres long, correct to the nearest hundred kilometres. Complete the statement about the length, *L* kilometres, of the River Nile.

Answer
$$\langle L \rangle$$
 [2]

11

The table below is part of a bus timetable

	City centre 1115		1230	13 10	1340	
Heatherton		1125	1240	13 20	1350	
	Rykneld	1129	1244	1324	1354	

(a) The 1115 bus left the City centre on time and arrived at Rykneld 2 minutes early. How many minutes did it take to reach Rykneld?

Answer(a)	 min	[1]
11.05 6. (60)	 	L -

For Examiner's

Use

(b) Paulo walked to the bus stop at Heatherton and arrived at 1256.

The next bus arrived on time.

How many minutes did Paulo wait for the bus?

$$Answer(b) \qquad \qquad \min \quad [1]$$

12 The line with equation y = 2x - k passes through the point (4, 0). Work out the value of k.

13 Write 0.00578

(a) in standard form,

$$Answer(a)$$
 [1]

(b) correct to 2 significant figures,

(c) correct to 2 decimal places.

14 Without using your calculator, work out

 $\frac{5}{8} \div 3\frac{3}{4}.$

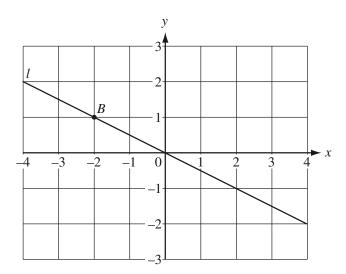
For Examiner's Use

Give your answer as a fraction in its lowest terms. You must show **all** your working.

Answer

[3]

15



- (a) Mark clearly on the diagram the point with co-ordinates (3, 2) and label it A. [1]
- (b) Write down the co-ordinates of the point B.

Answer(b) (_____ , ____) [1]

(c) Find the gradient of the line l.

Answer(c) [1]

16 Simplify

For Examiner's Use

(a) $\left(\frac{1}{p}\right)^0$

Answer(a) [1]

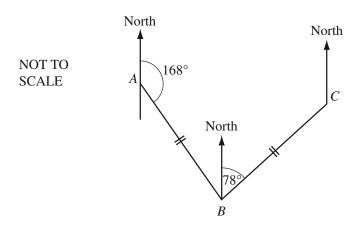
(b) $q^4 \times q^7$,

Answer(b) [1]

(c) $(r^2)^{-3}$.

 $Answer(c) \qquad \qquad [1]$

17



The diagram shows the route of a fishing boat.

The boat sails from A to B on a bearing 168° and then from B to C on a bearing 078°. AB = BC.

(a) Show that angle $ABC = 90^{\circ}$.

Answer(a)

[1]

(b) Work out the bearing of C from A.

Answer(b) [2]

12	(a)	Calculate the volume	e of a c	ulinder o	f radine	50 cm and	height	138 cm
10	(a)	Calculate the volume	or a c	viiiidei o	i raurus .	ocin and	Height	130011

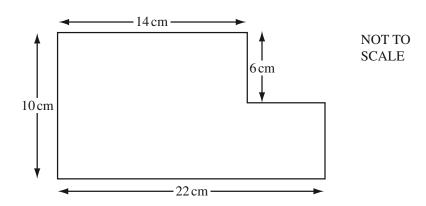
For Examiner's Use

Answer(a)	cm^3	[2]
		L-1

(b) Write your answer to part (a) in cubic metres.

Answer(b)	 m^3	[1]
111151101	***	L.

19



For the shape above, work out

(a) the perimeter,

(b) the area.

For Examiner's Use

20	(a) 85% of the seeds in a packet will produce red flowers.One seed is chosen at random.What is the probability that it will not produce a red flower?				
			Answer(a)	[1]	
	(b)	A box of 15 pencils contains 5 red, 4 yellow One pencil is chosen at random from the box Find the probability that it is			
		(i) yellow,	Answer(b)(i)	[1]	
		(ii) yellow or blue,	Answer(b)(ii)	[1]	
	((iii) green.	Answer(b)(iii)	[1]	
21		$D = \frac{12 \text{ cm}}{8c}$	SCALE		
	In th	the diagram BC is parallel to DE .			
	(a)	Complete the following statement. Triangle <i>ABC</i> is	to triangle ADE.	[1]	
	(b)	AB = 12 cm, $BC = 8 cm$ and $DE = 10 cm$. Calculate the length of AD .			
	(c)	Angle $ABC = 68^{\circ}$. Calculate the size of the reflex angle at D .	Answer(b) cm	[2]	
			Answer(c)	[2]	

22 A travel brochure contains 24 pictures from different countries. The table shows how many pictures there are from each country.

For Examiner's Use

Country	Number of pictures	Angle in a pie chart
Argentina	6	90°
South Africa	10	150°
Australia	3	
New Zealand		

(a) Complete the table.

[3]

(b) Complete the pie chart accurately and label the sectors for South Africa, Australia and New Zealand.



[2]

© UCLES 2008 0580/01/O/N/08

BLANK PAGE

For Examiner's Use

BLANK PAGE

BLANK PAGE

Permission to reproduce items where third party owned material protected by copyright is included has been sought and cleared where possible. Every reasonable effort has been made by the publisher (UCLES) to trace copyright holders, but if any items requiring clearance have unwittingly been included, the publisher will be pleased to make amends at the earliest possible opportunity.

University of Cambridge International Examinations is part of the Cambridge Assessment Group. Cambridge Assessment is the brand name of University of Cambridge Local Examinations Syndicate (UCLES), which is itself a department of the University of Cambridge.